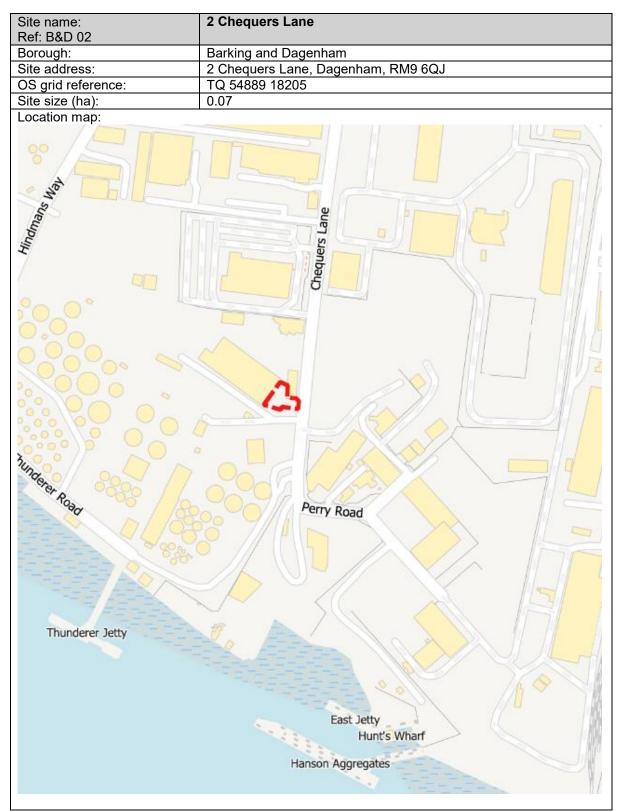
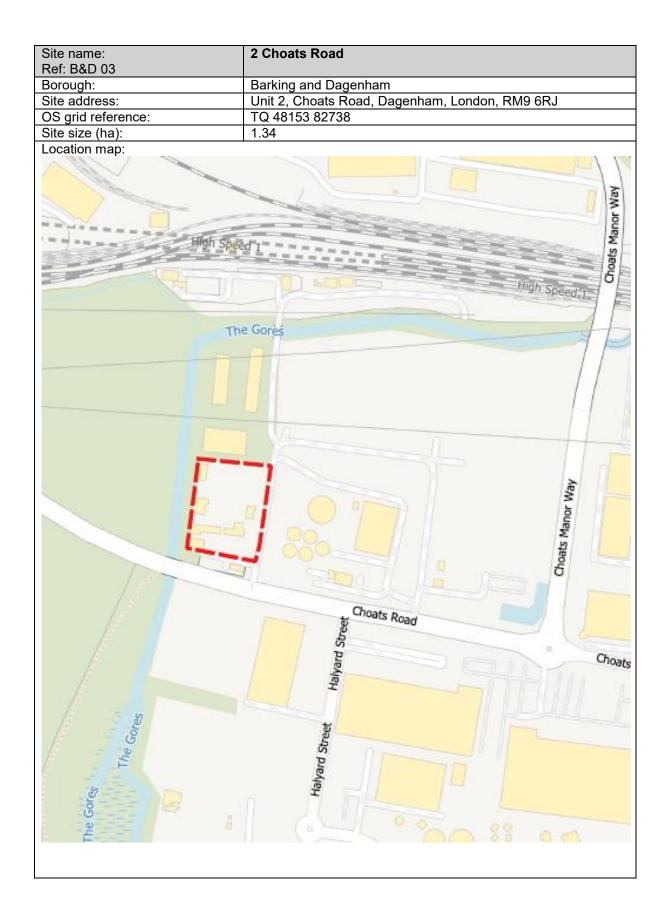
## Appendix 3 – Maps of Sites Proposed for Safeguarding (Indicative Locations)

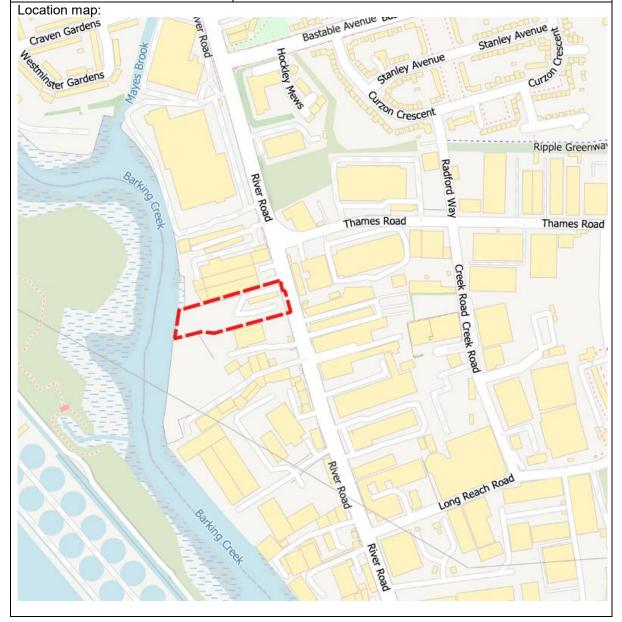
All map data from OpenStreetMap contains Ordnance Survey data © Crown copyright and database right 2010 to 2023. Contains national statistics data © Crown copyright and database right 2024

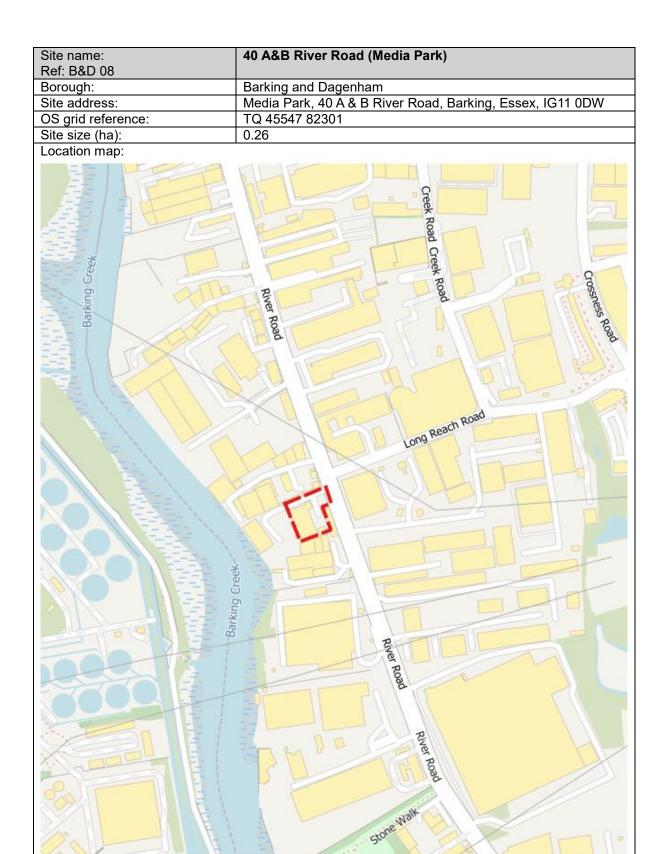
## London Borough of Barking and Dagenham

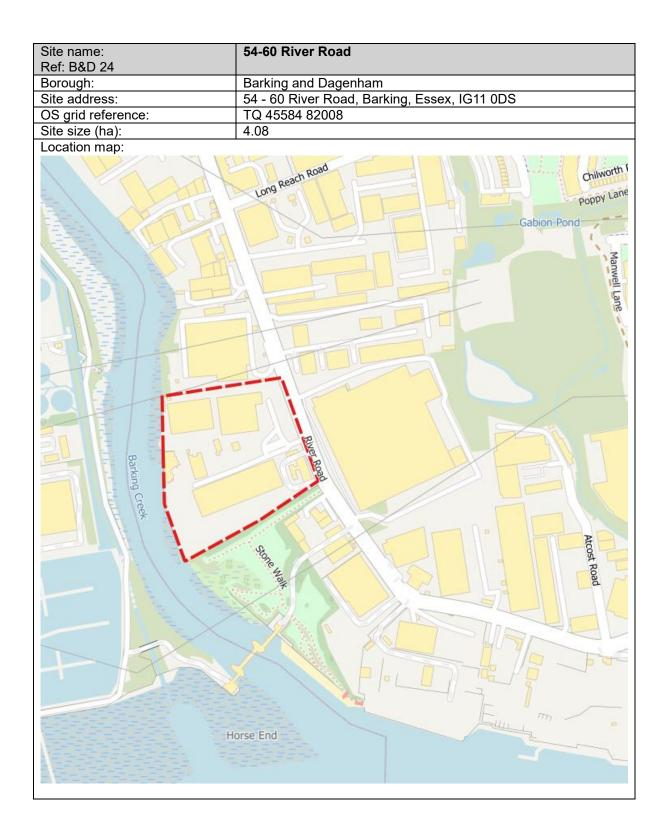




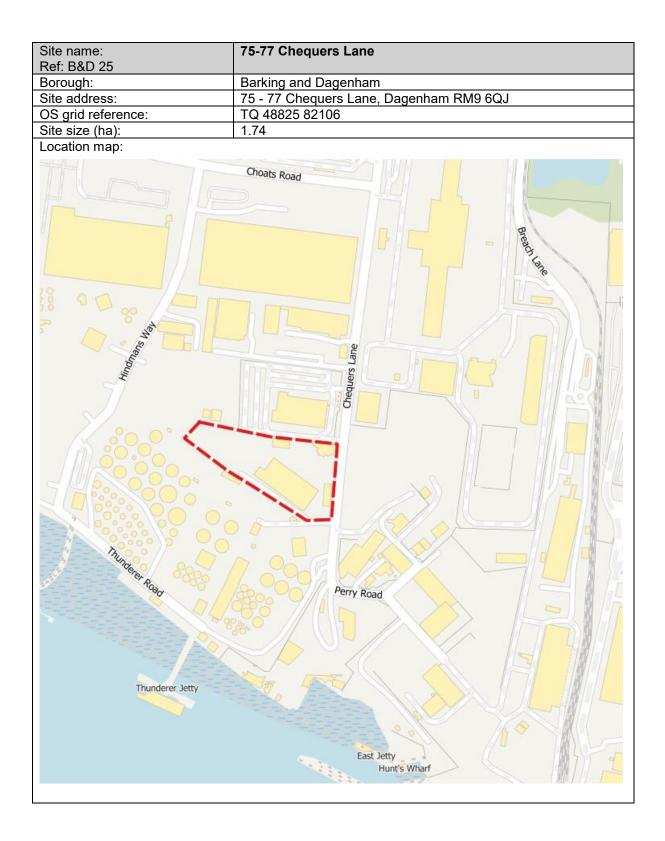
Site name: Ref: B&D 14	12-14 River Road (Alexander Wharf)
Borough:	Barking and Dagenham
Site address:	12-14 River Road, Barking, Essex, IG11 0DG
OS grid reference:	TQ 45377 82670
Site size (ha):	0.67







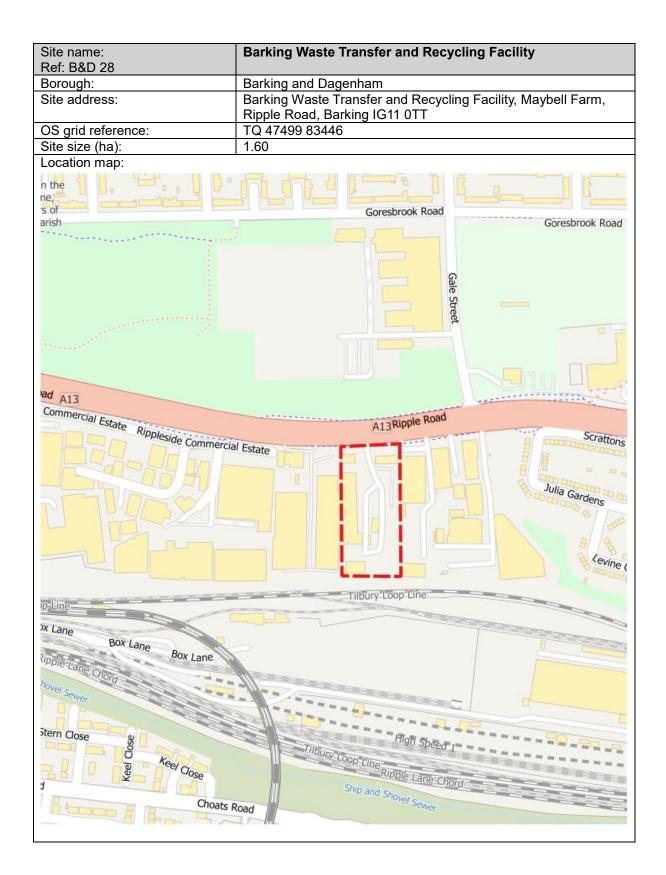


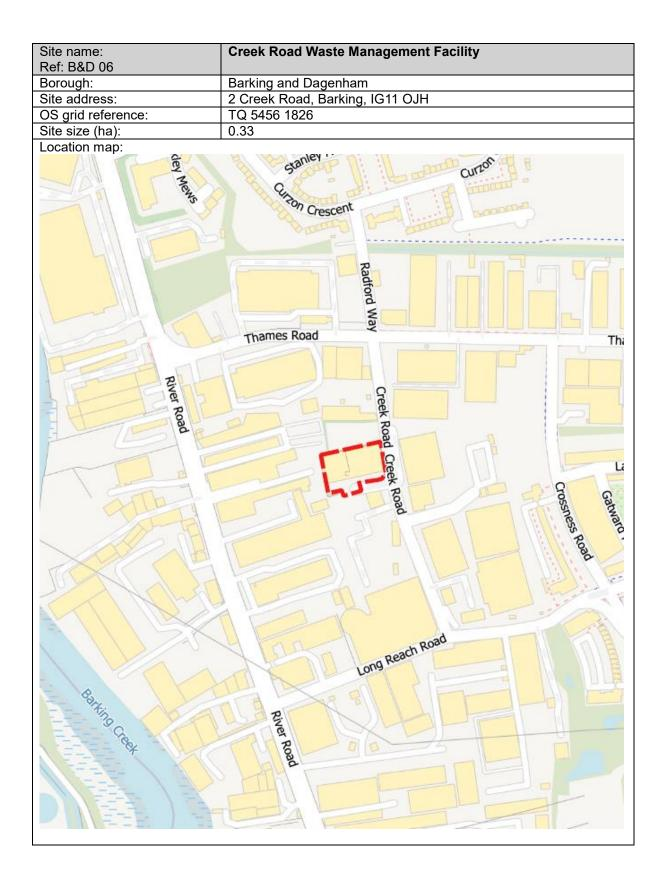


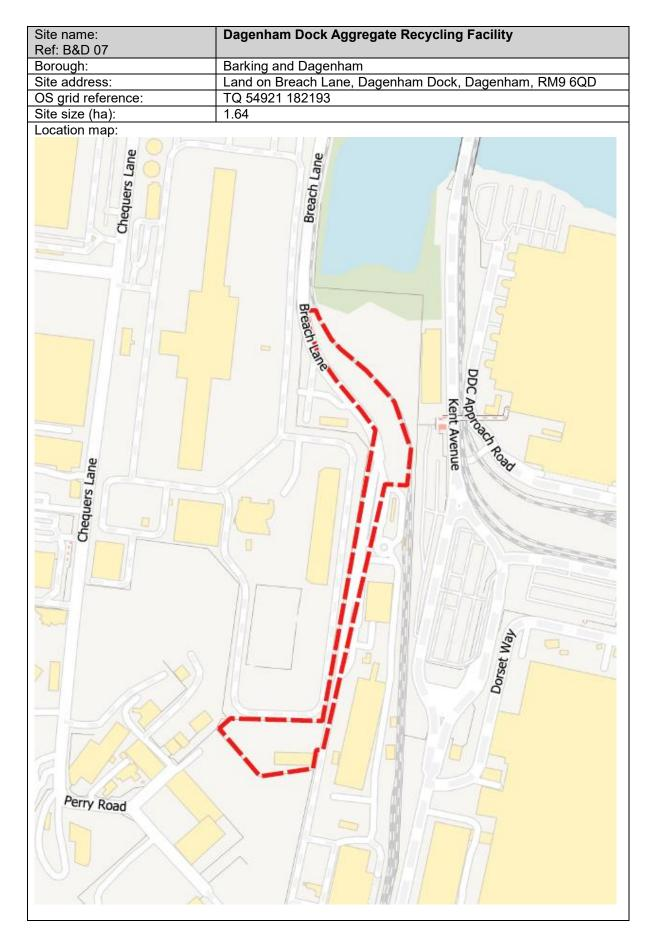
Site name: Ref: B&D 27	Barking Transfer Station
Borough:	Barking and Dagenham
Site address:	New Free Trade Wharf, 40 River Road, Barking IG11 0DW
OS grid reference:	TQ 45499 82289
Site size (ha):	0.26
I sasting as and	· · · · · · · · · · · · · · · · · · ·

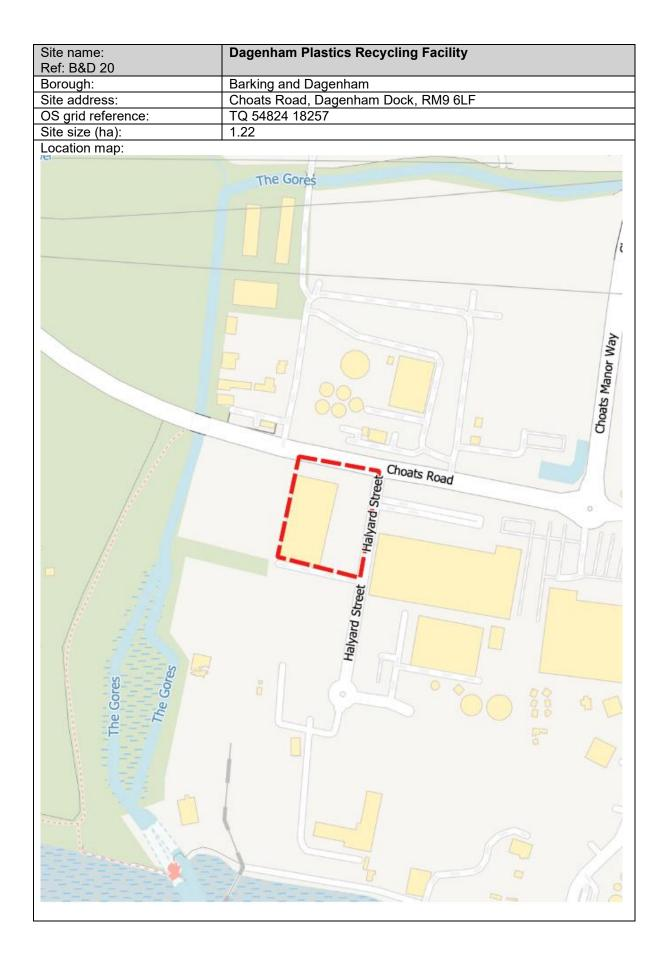
Location map:

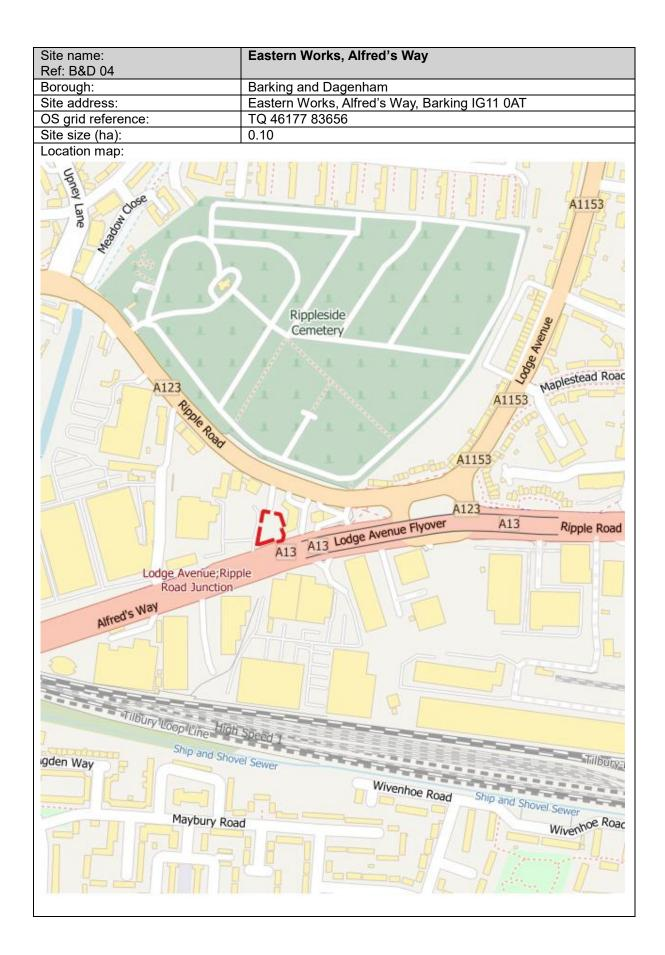


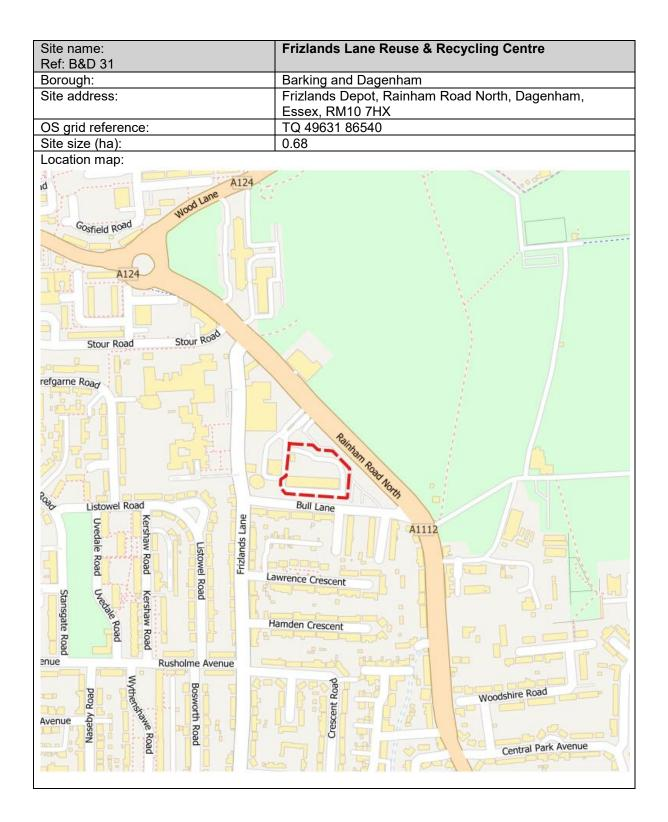








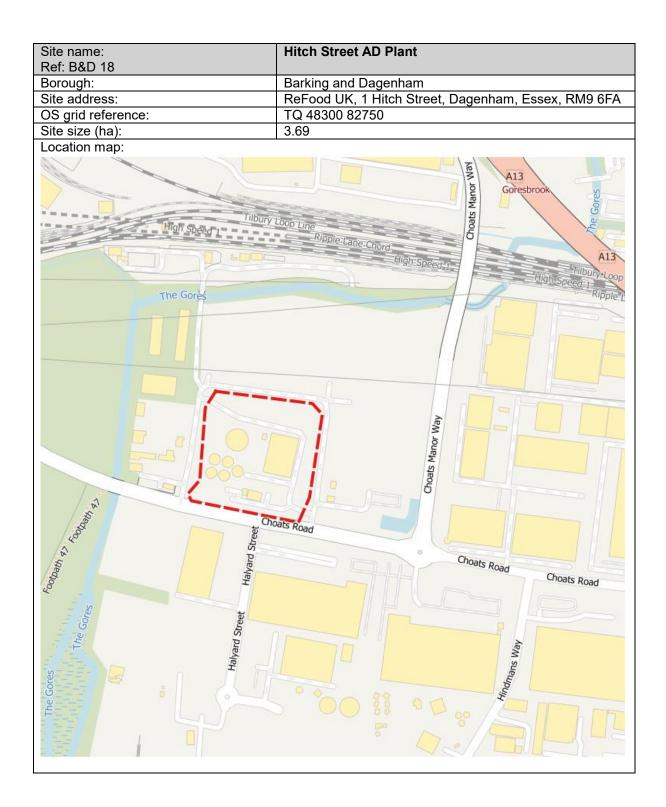


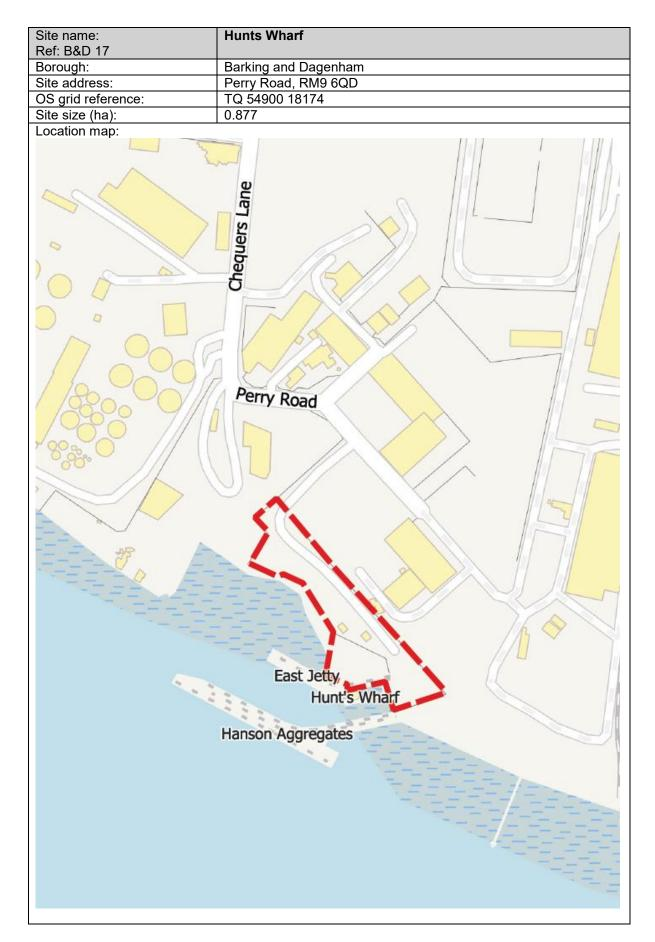




Project: East London Joint Waste Plan Document: Regulation 19 Submission Plan – Appendix 3 Version: Final 12.02.25

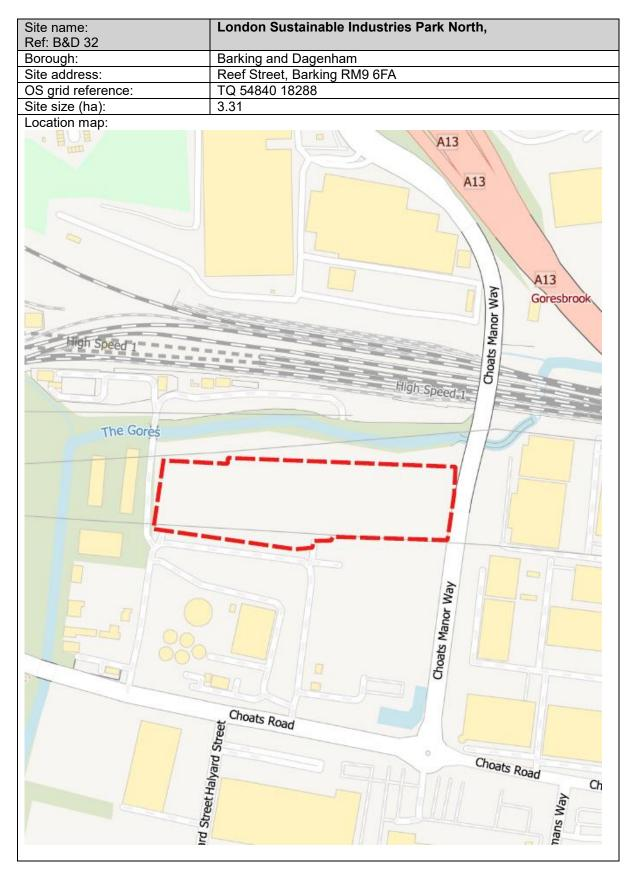




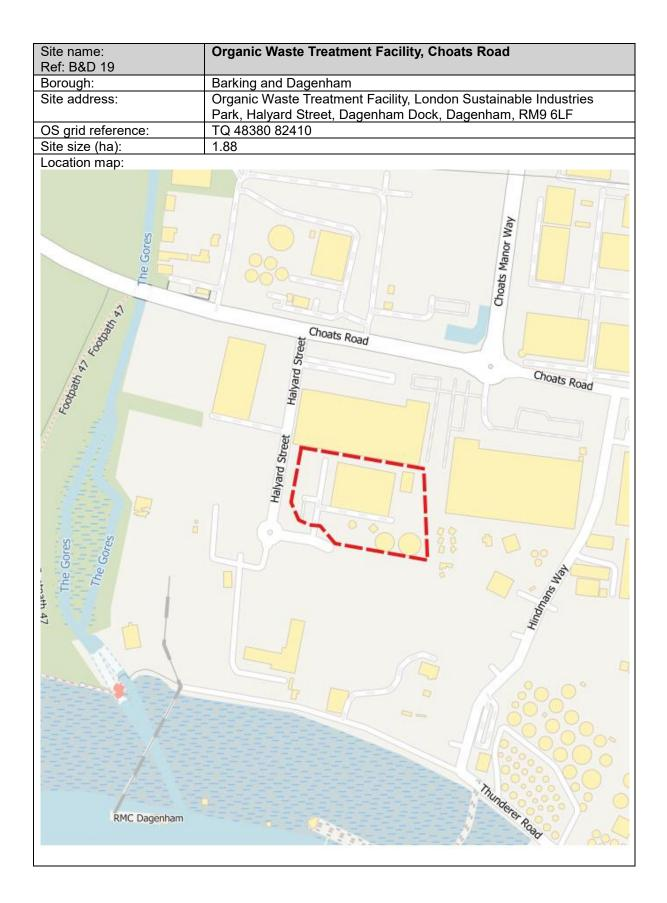


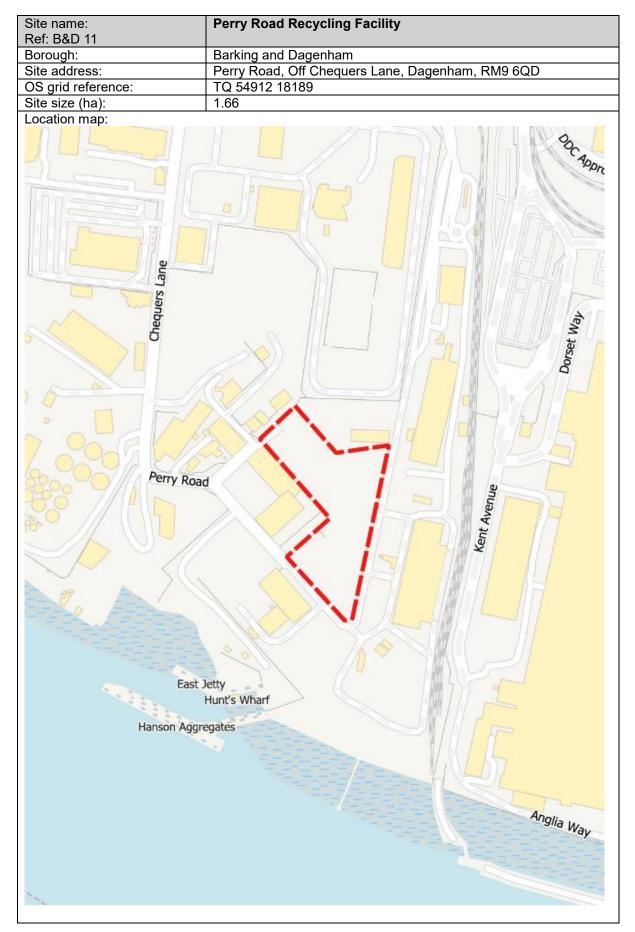
Site name:	Kingsbridge Road
Ref: B&D 22	
Borough:	Barking and Dagenham
Site address:	Kingsbridge Road, Barking, IG11 0BD
OS grid reference:	TQ 54494 18312
Site size (ha):	0.91
Leastion many	

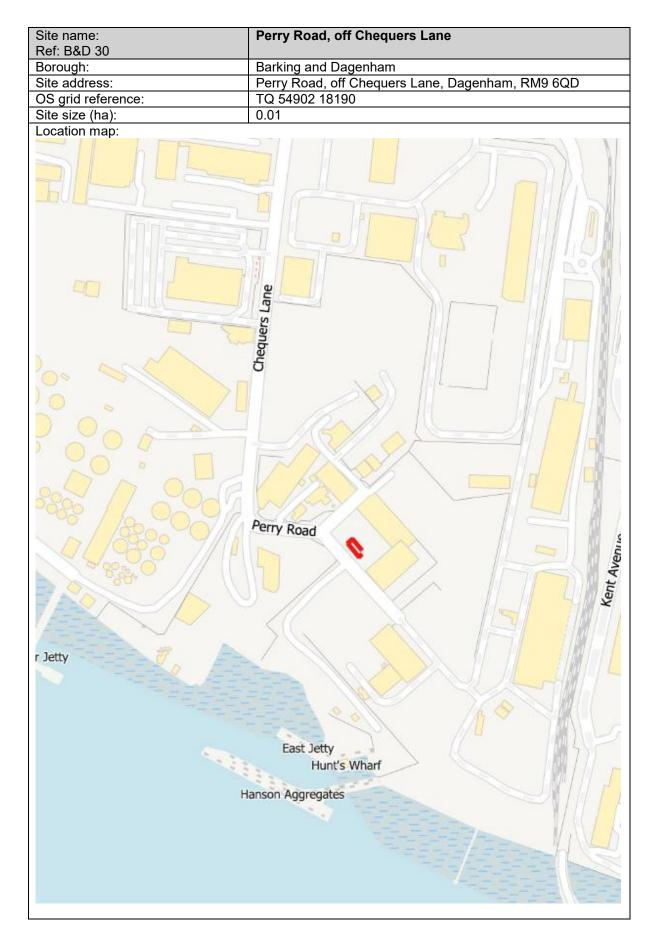


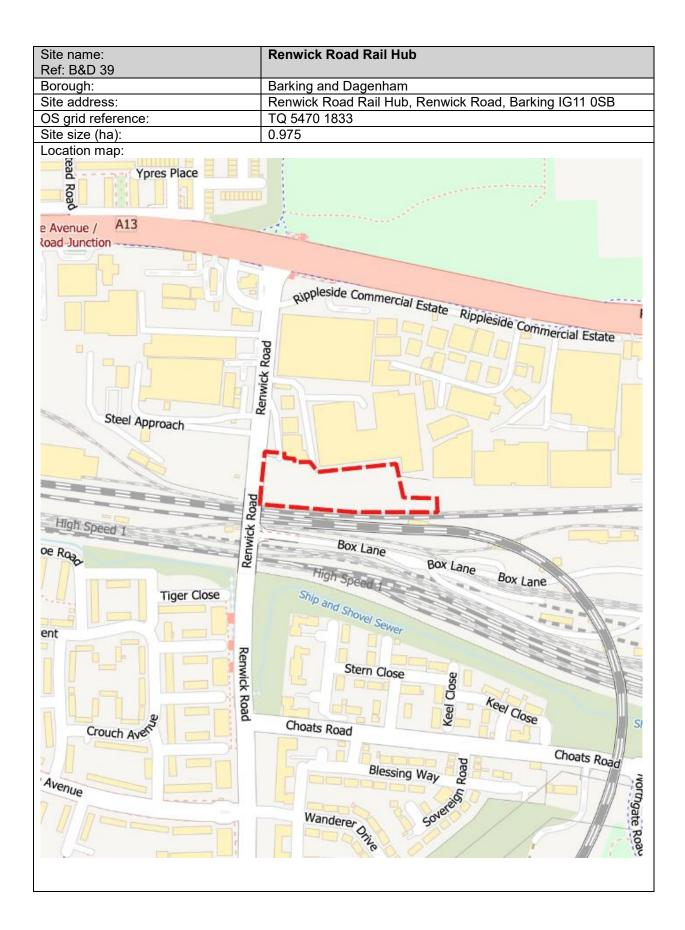


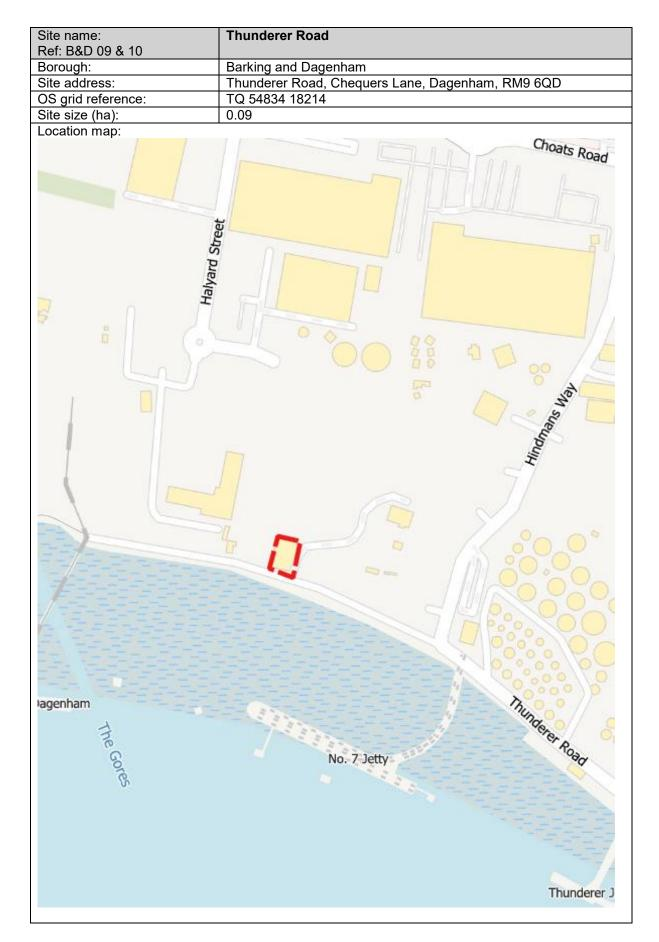
Project: East London Joint Waste Plan Document: Regulation 19 Submission Plan – Appendix 3 Version: Final 12.02.25



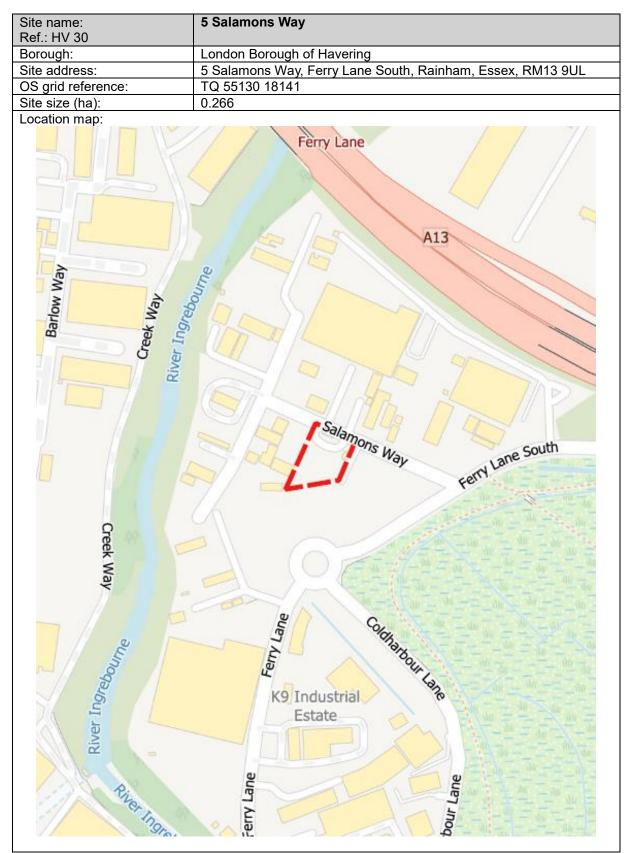


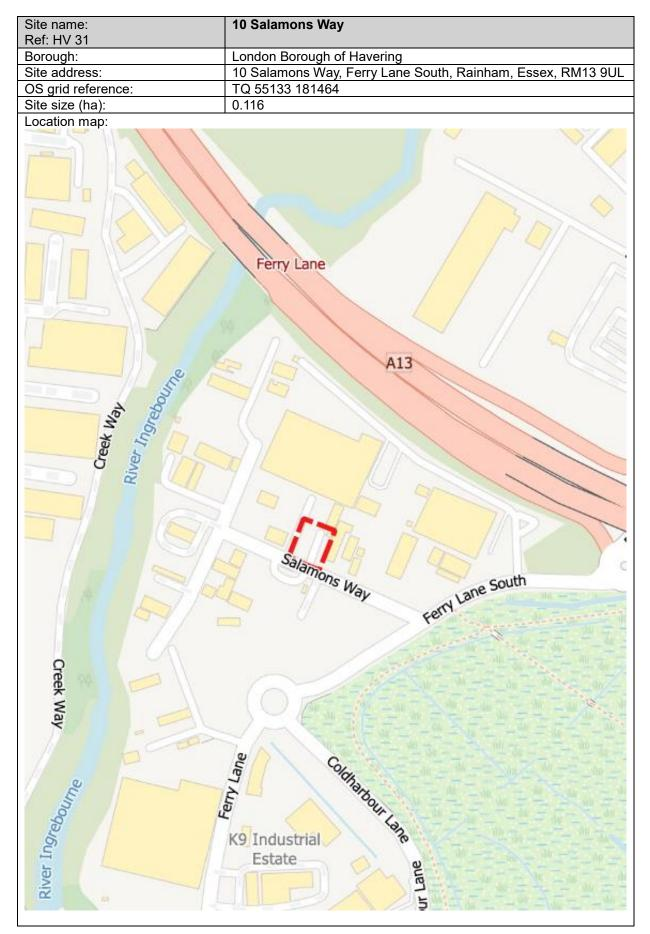




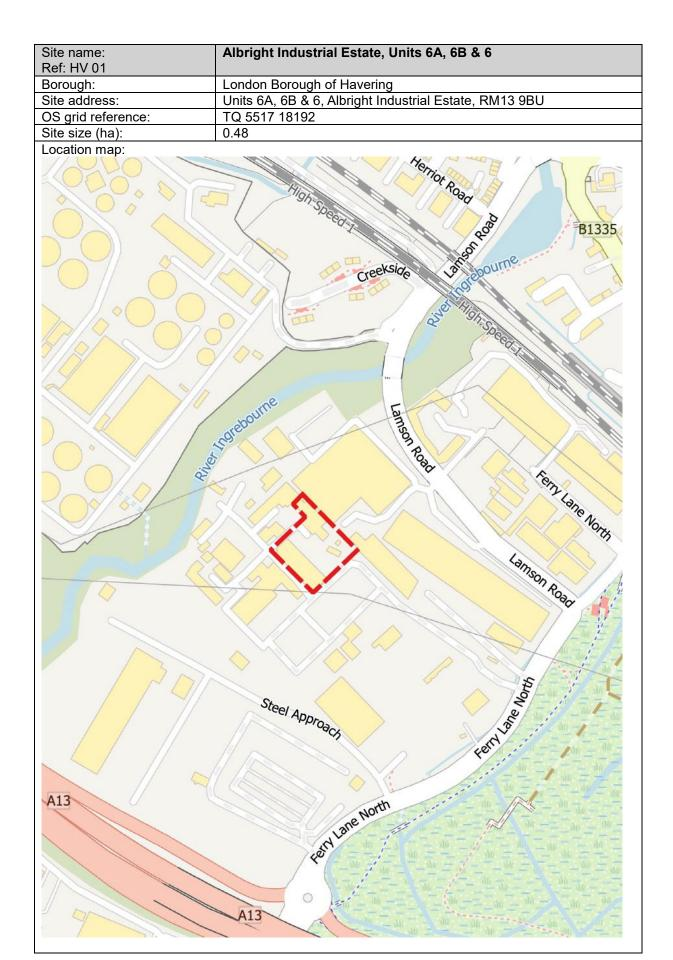


## London Borough of Havering

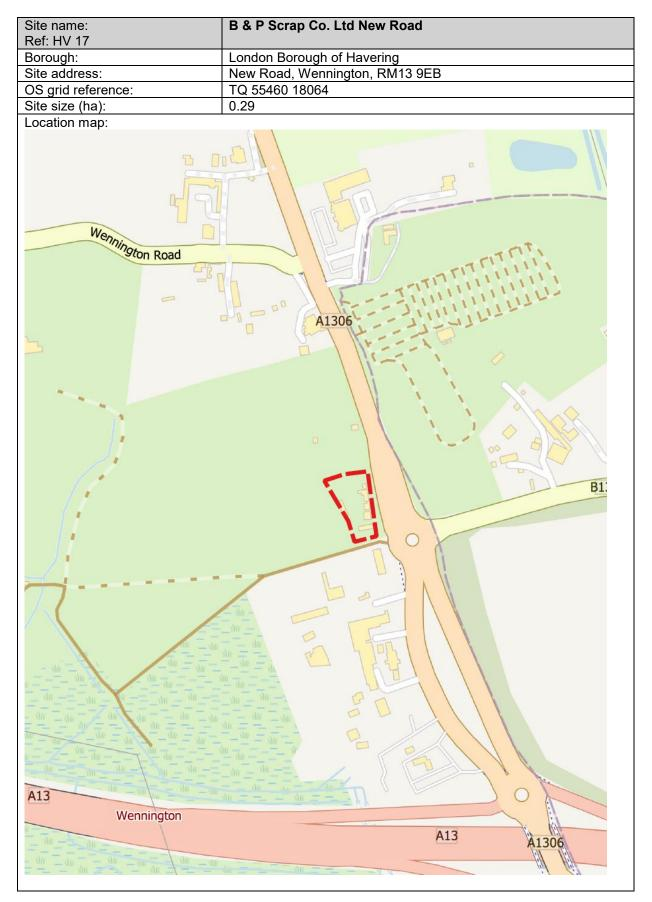




Project: East London Joint Waste Plan Document: Regulation 19 Submission Plan – Appendix 3 Version: Final 12.02.25

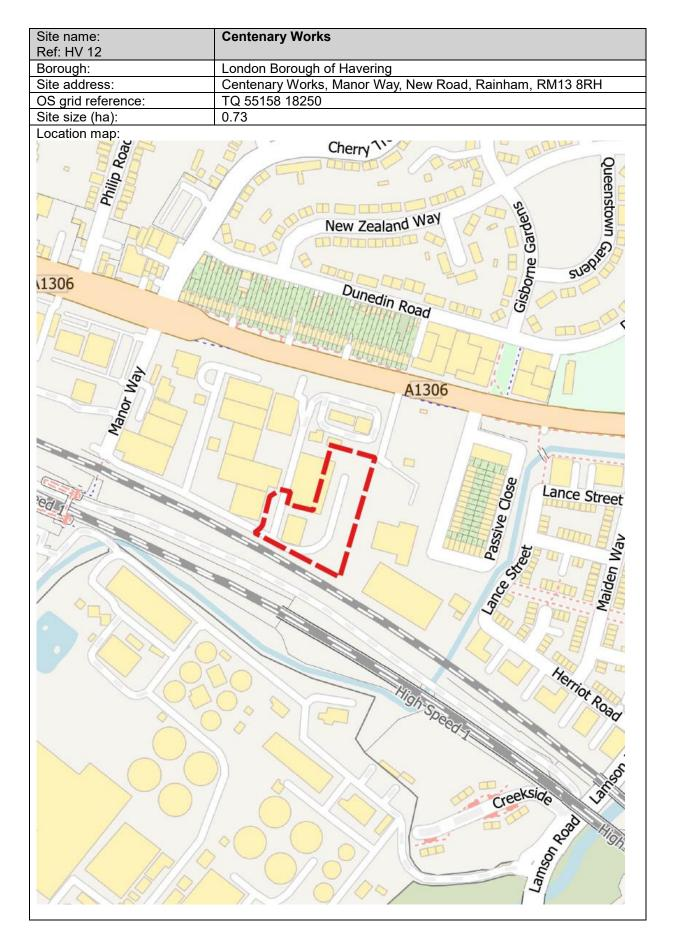


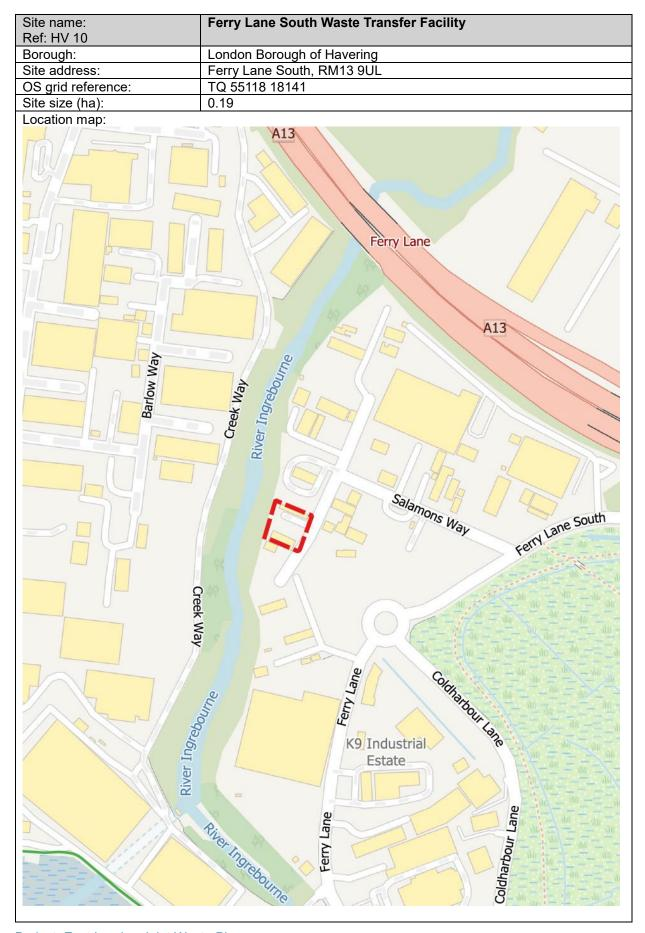
Project: East London Joint Waste Plan Document: Regulation 19 Submission Plan – Appendix 3 Version: Final 12.02.25

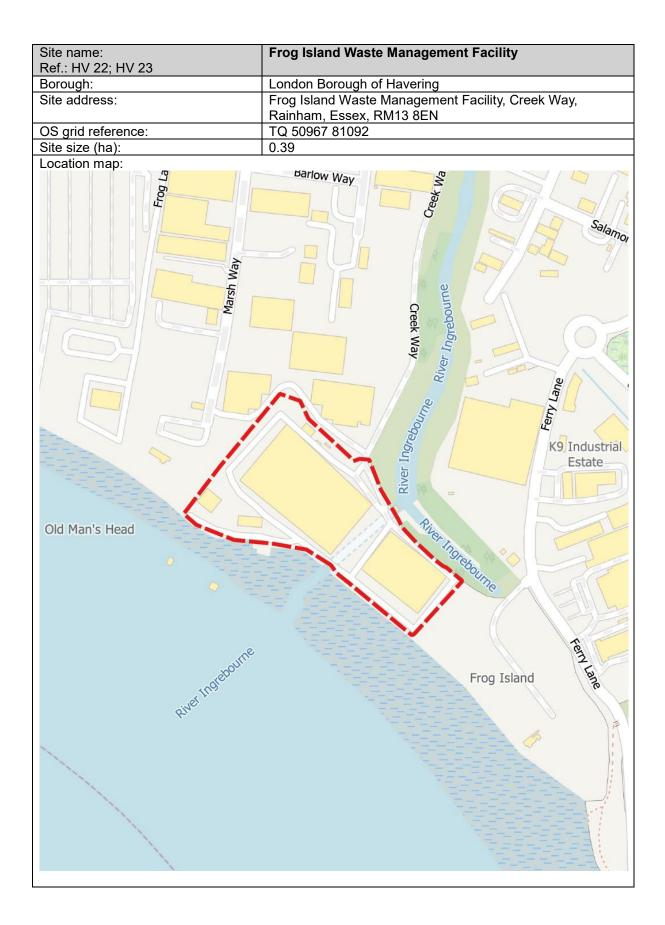


Project: East London Joint Waste Plan Document: Regulation 19 Submission Plan – Appendix 3 Version: Final 12.02.25

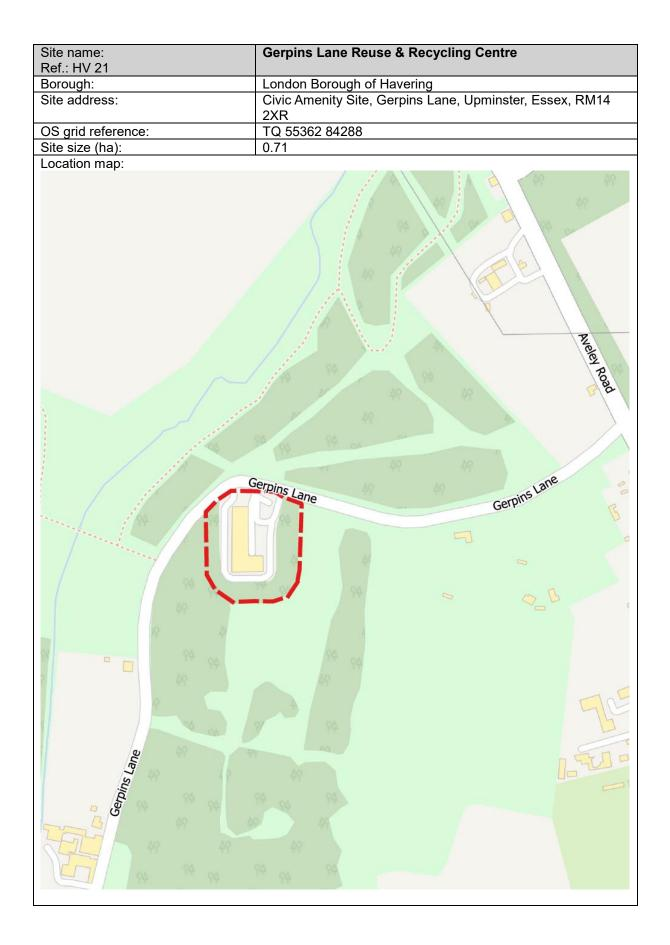


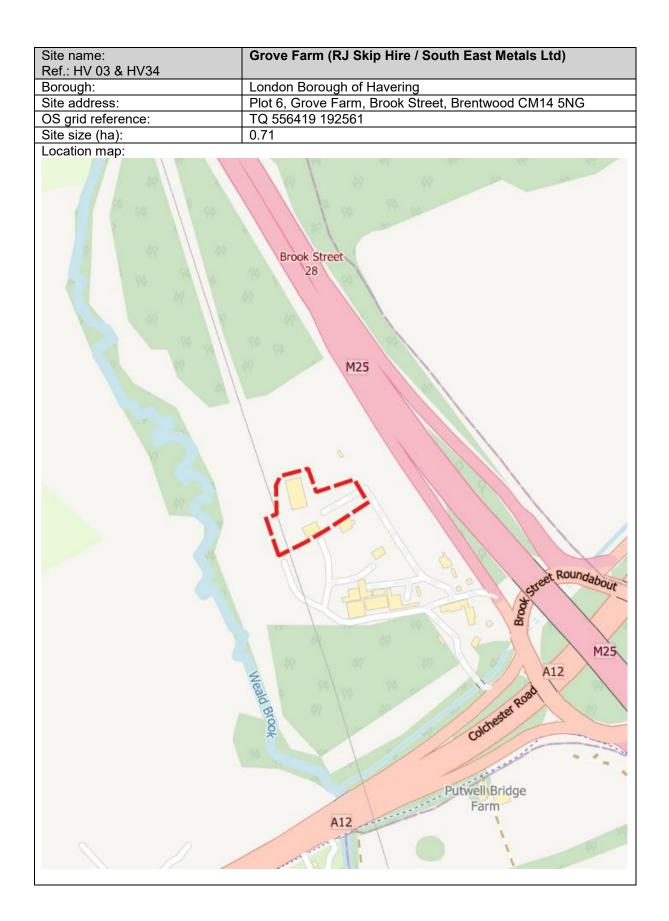


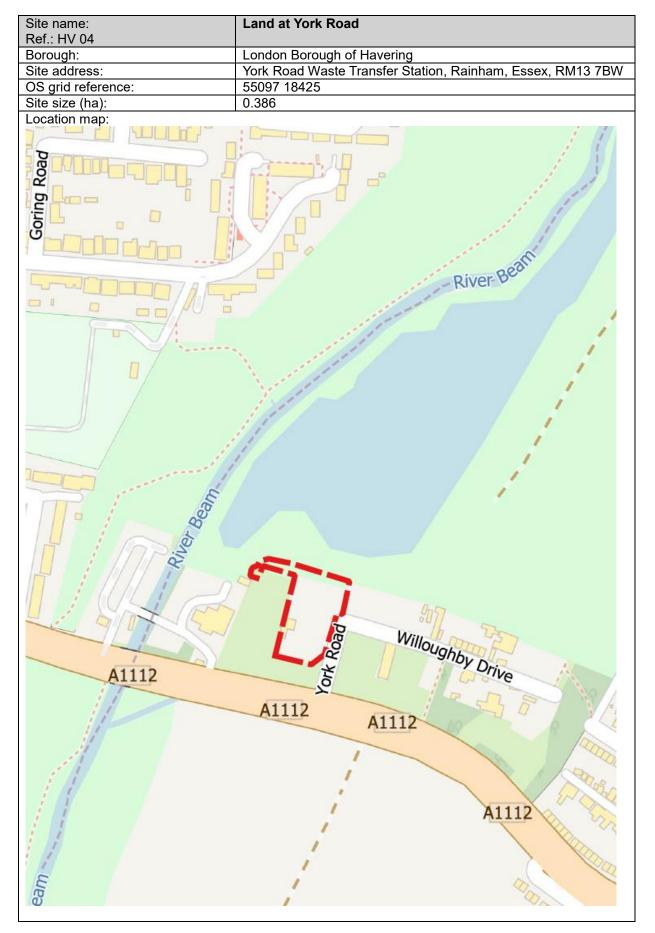




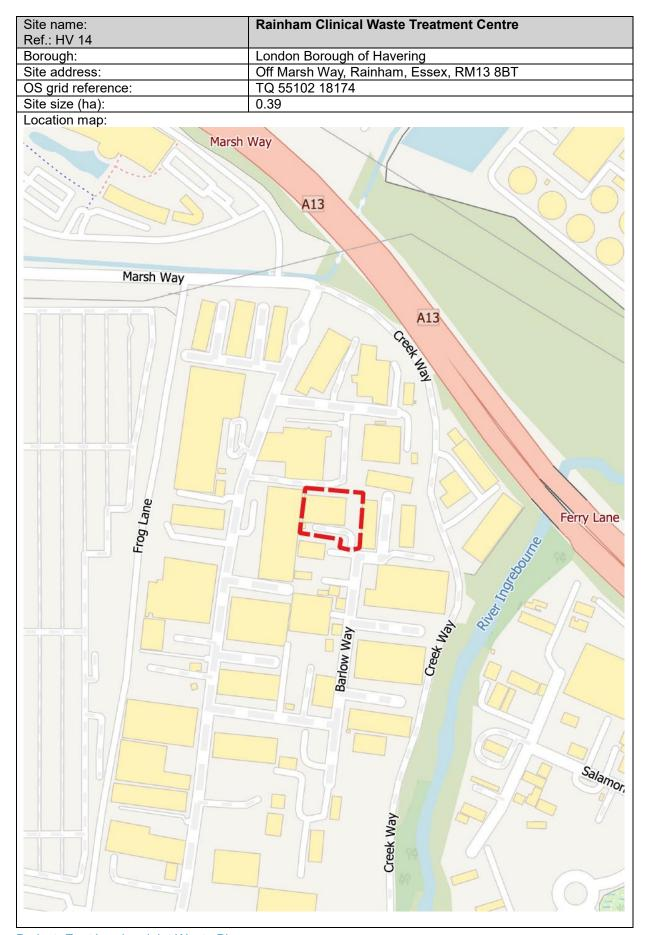




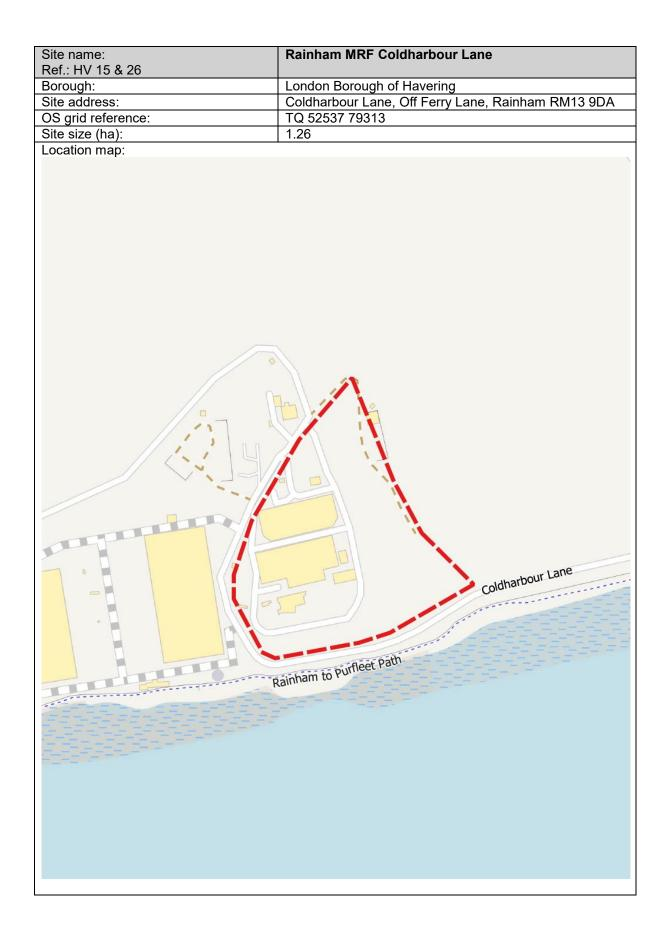




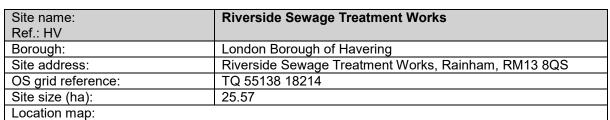
Project: East London Joint Waste Plan Document: Regulation 19 Submission Plan – Appendix 3 Version: Final 12.02.25



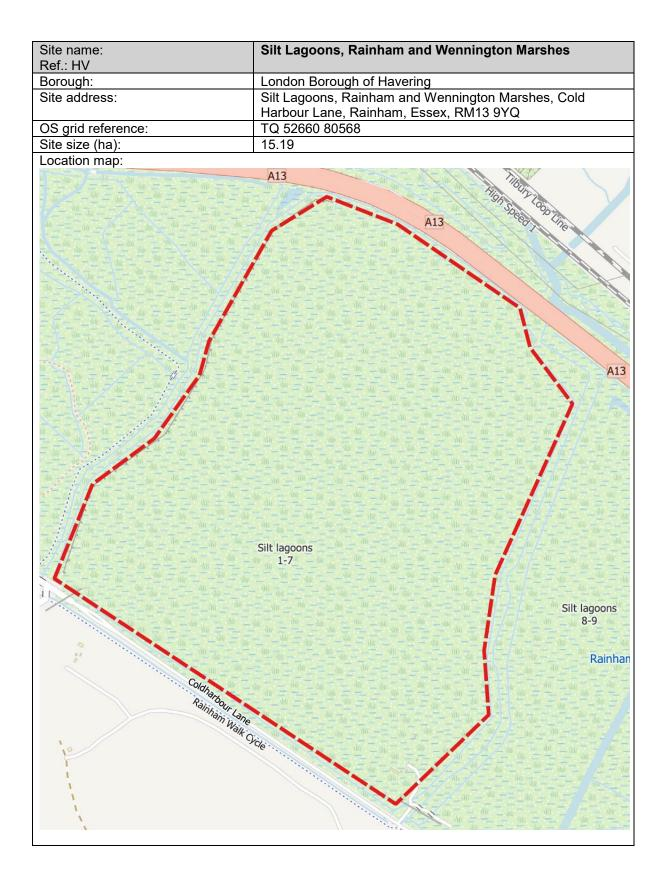
Project: East London Joint Waste Plan Document: Regulation 19 Submission Plan – Appendix 3 Version: Final 12.02.25

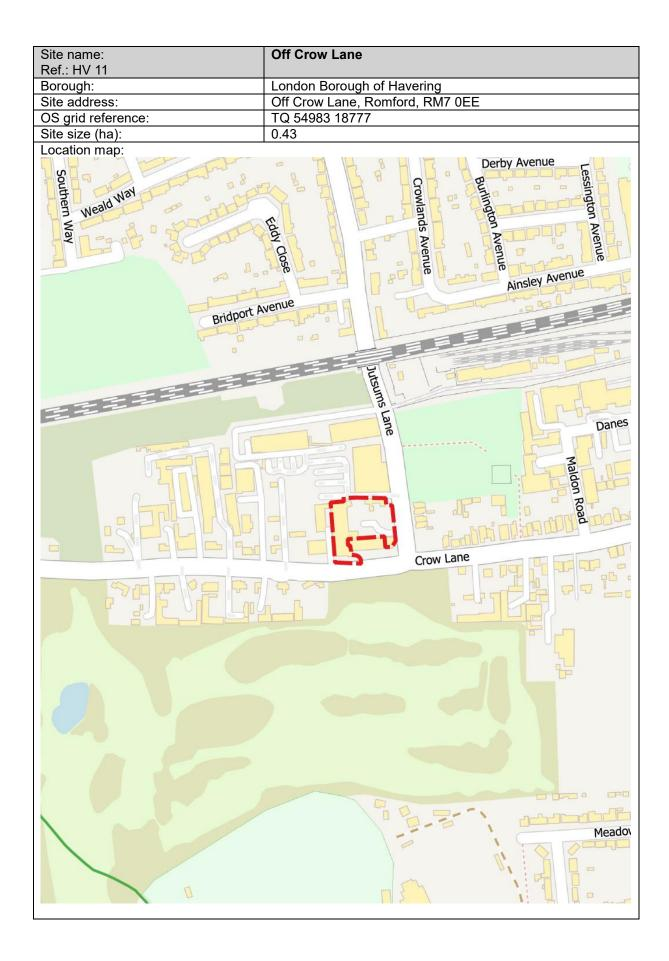


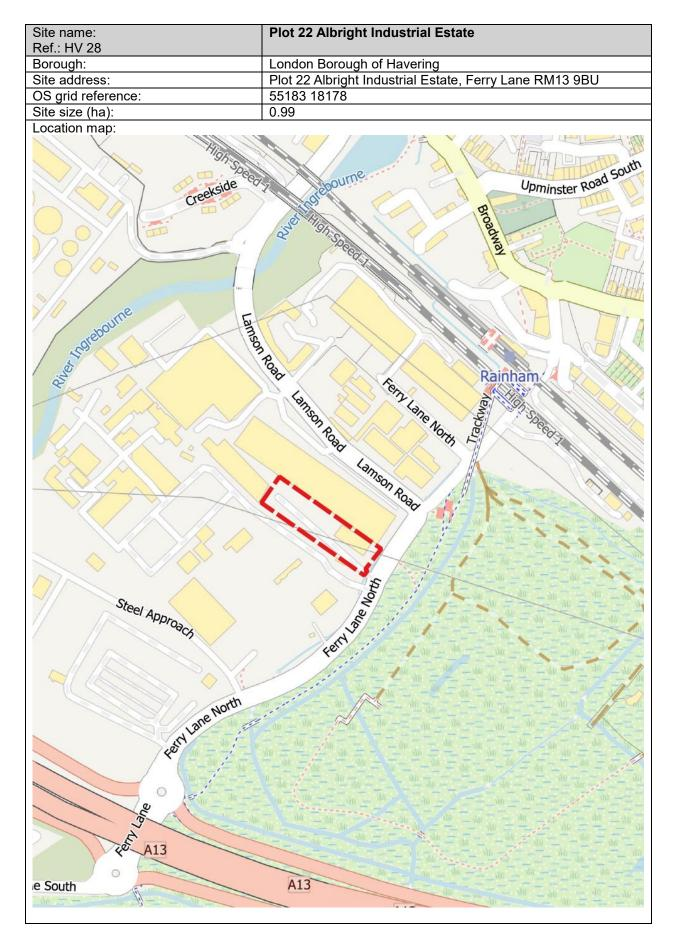




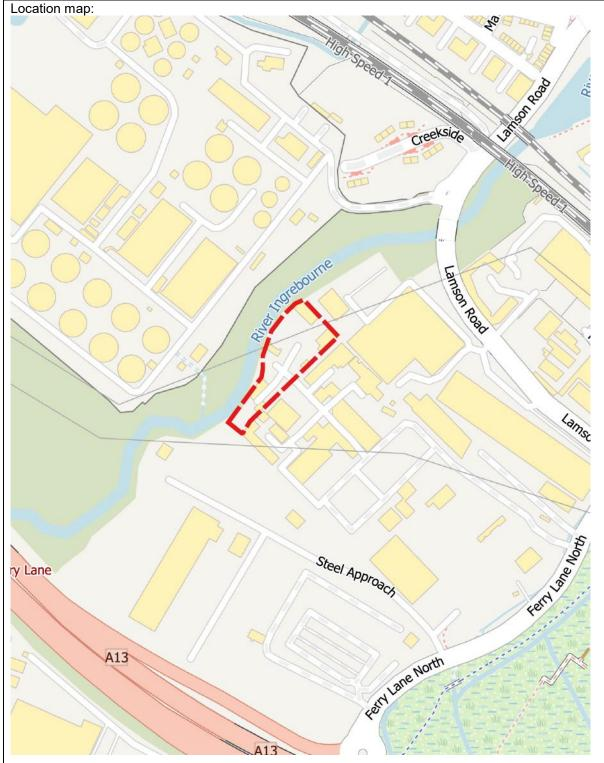


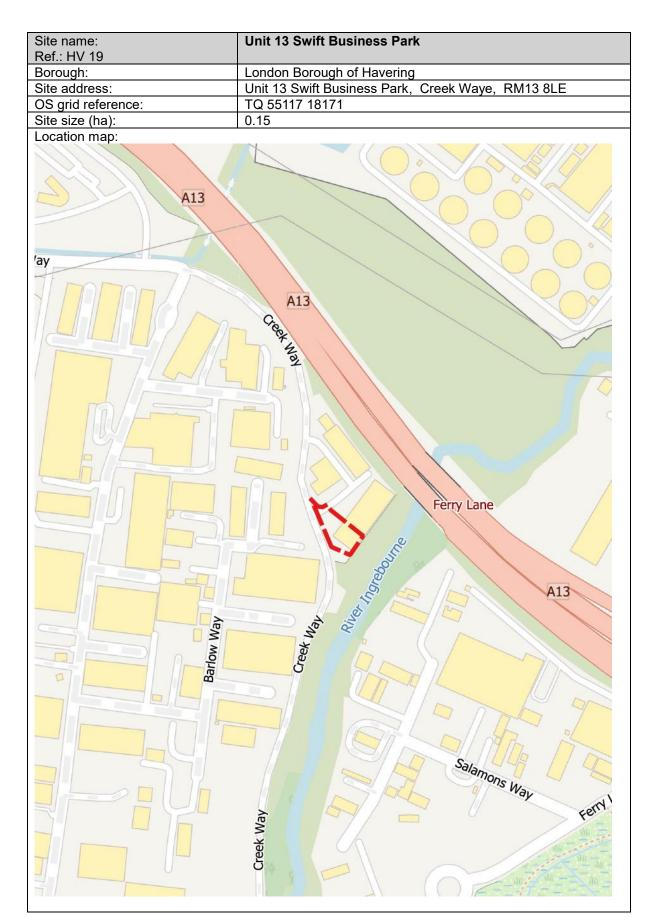






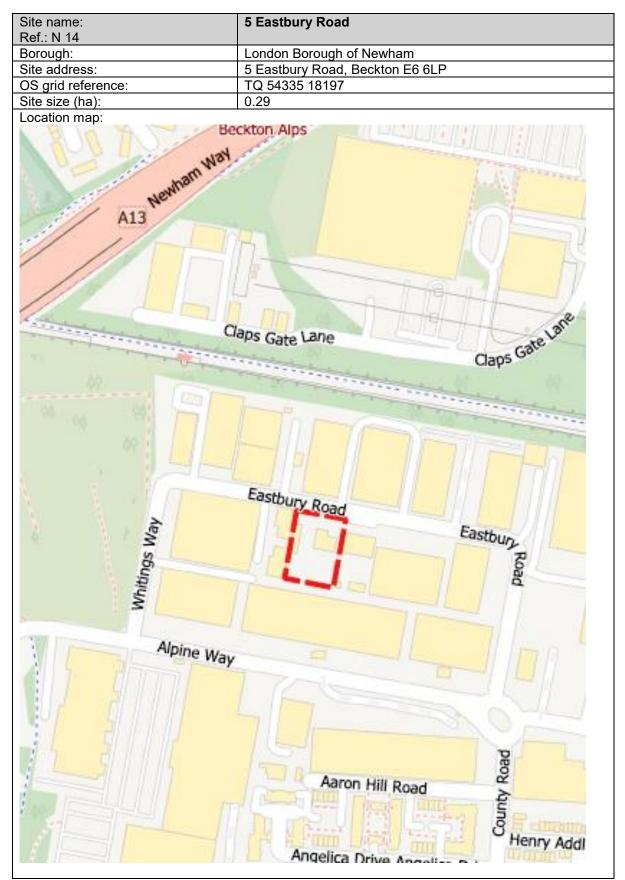
-
London Borough of Havering
Ferry Lane RM13 9BU
TQ 55161 18197
0.61





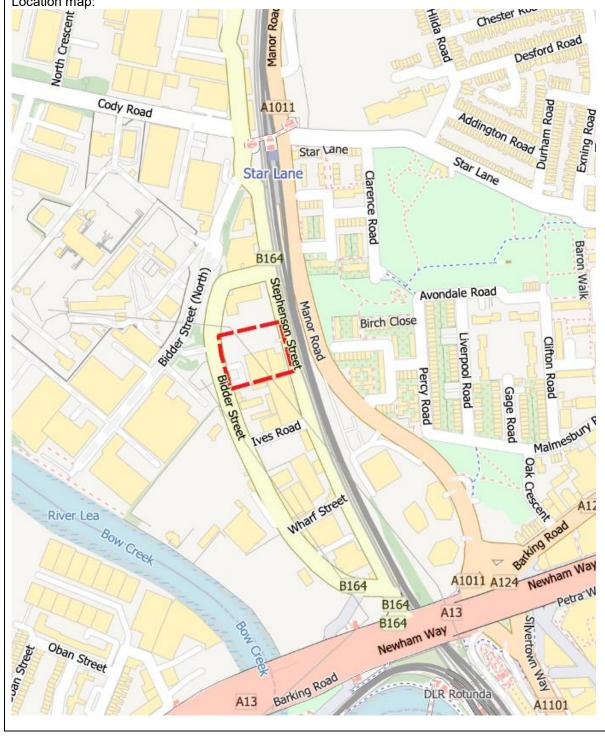


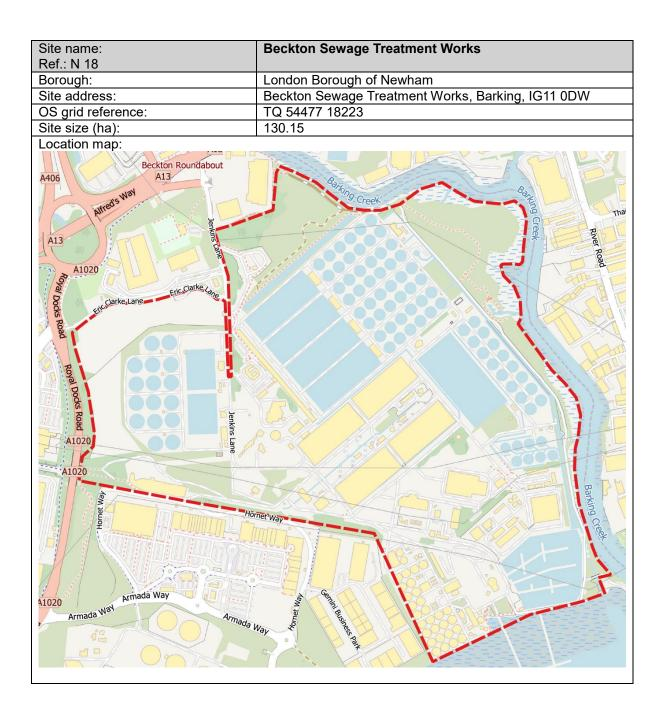
## London Borough of Newham

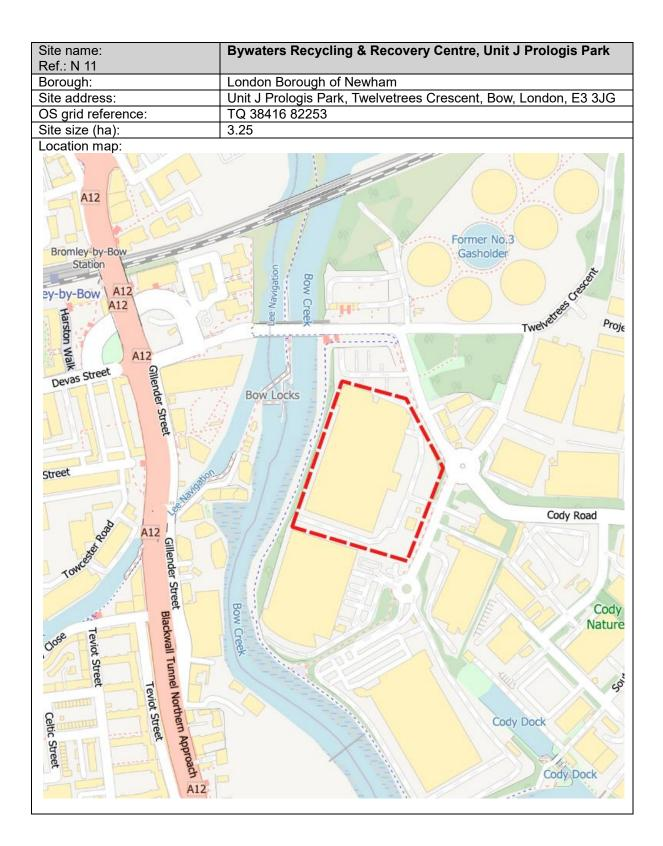


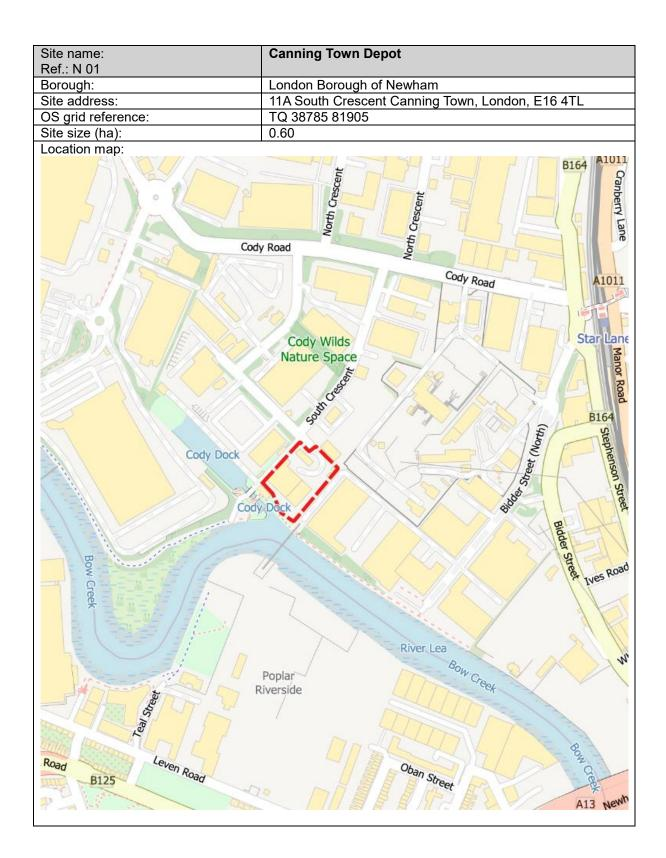
Site name: Ref.: N 05	Oasis Park, Stephenson Street
Borough:	London Borough of Newham
Site address:	Oasis Park, Stephenson Street, Canning Town, London, E16 4SA
OS grid reference:	TQ 39132 81838
Site size (ha):	0.54
Location man:	

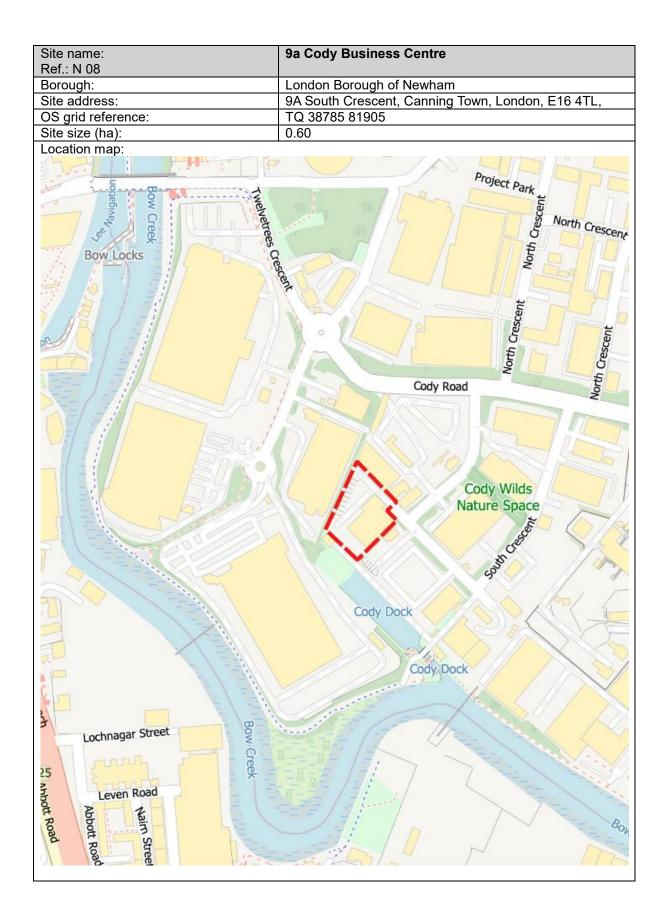
Location map:

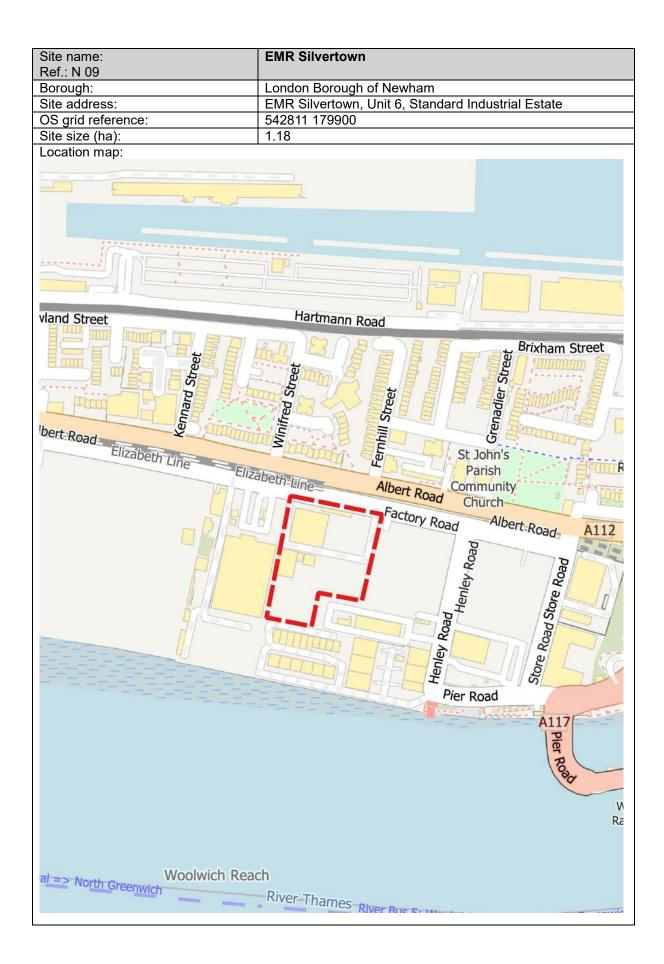


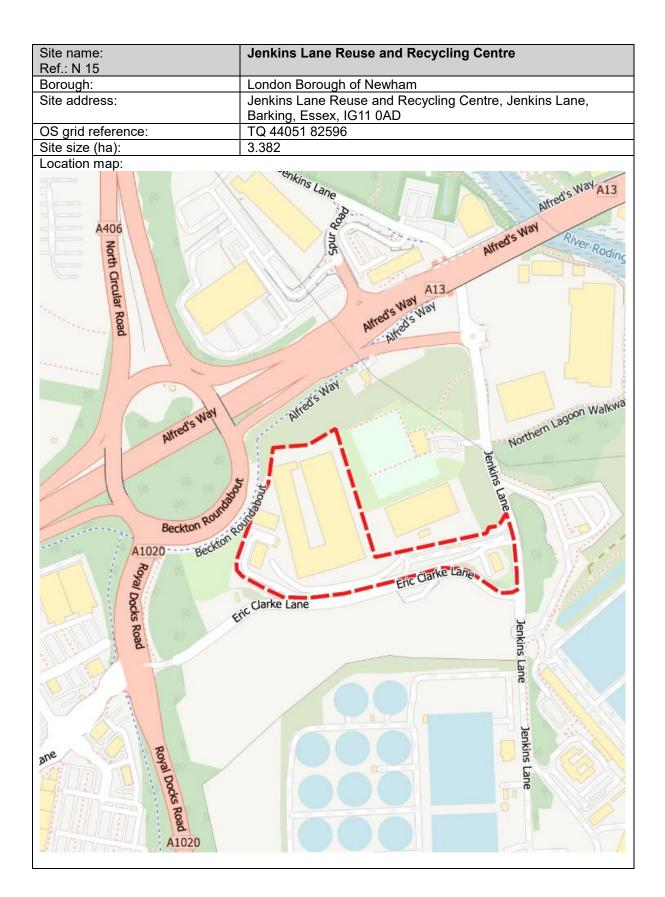


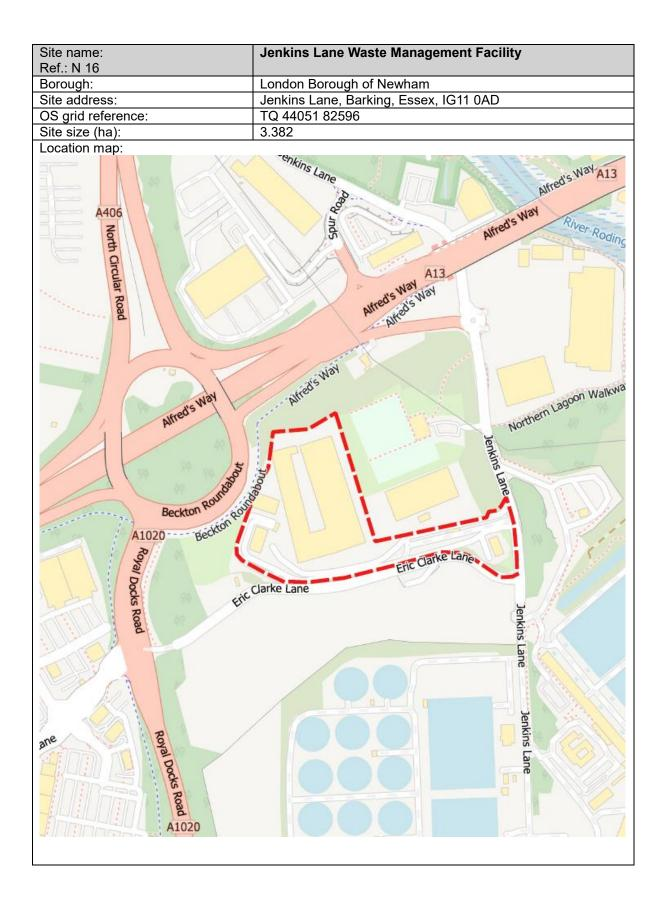


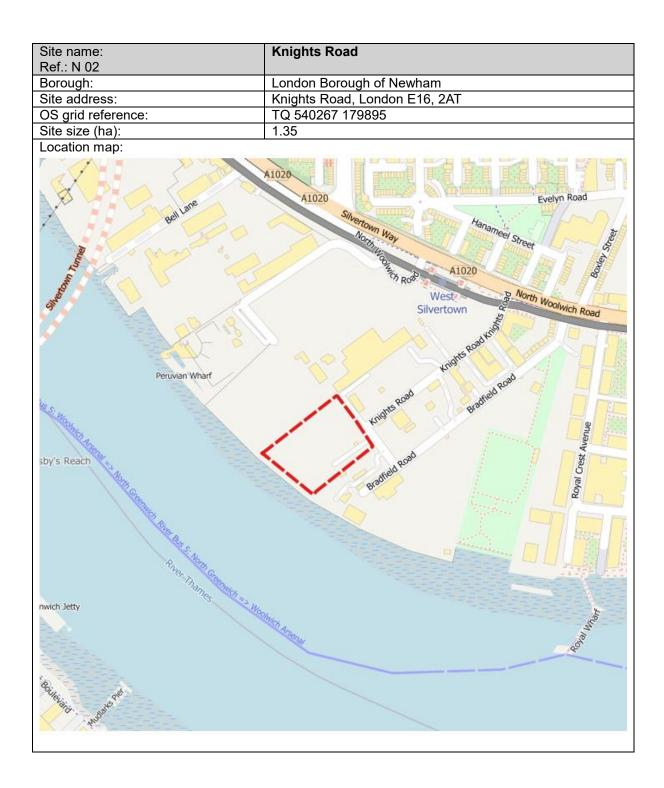


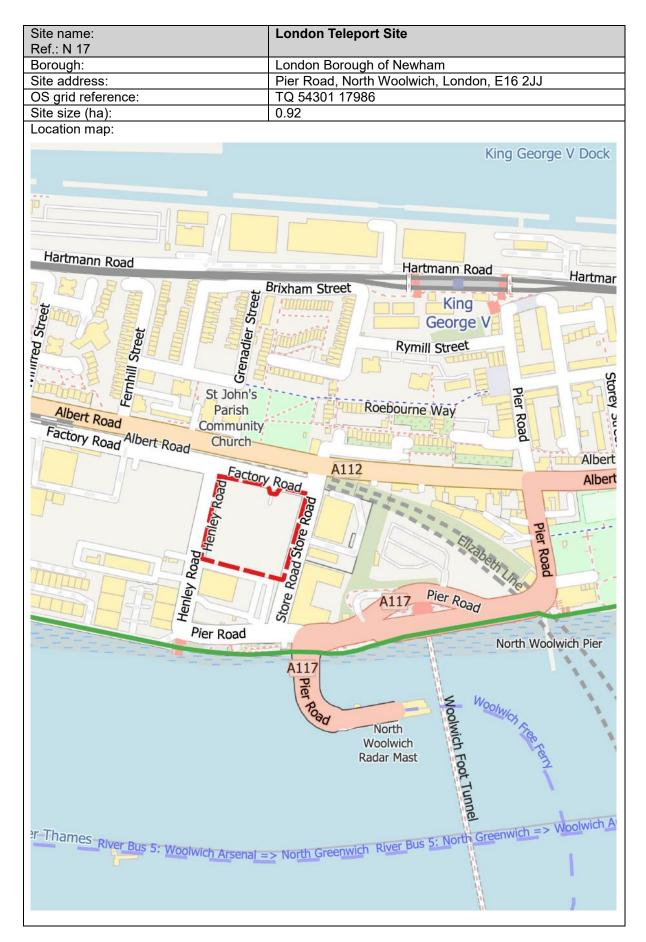


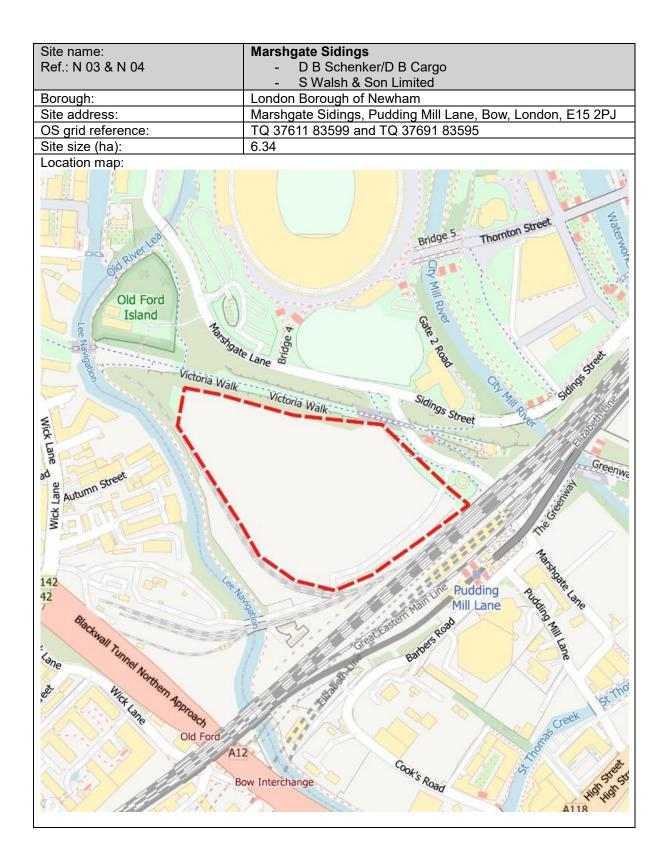


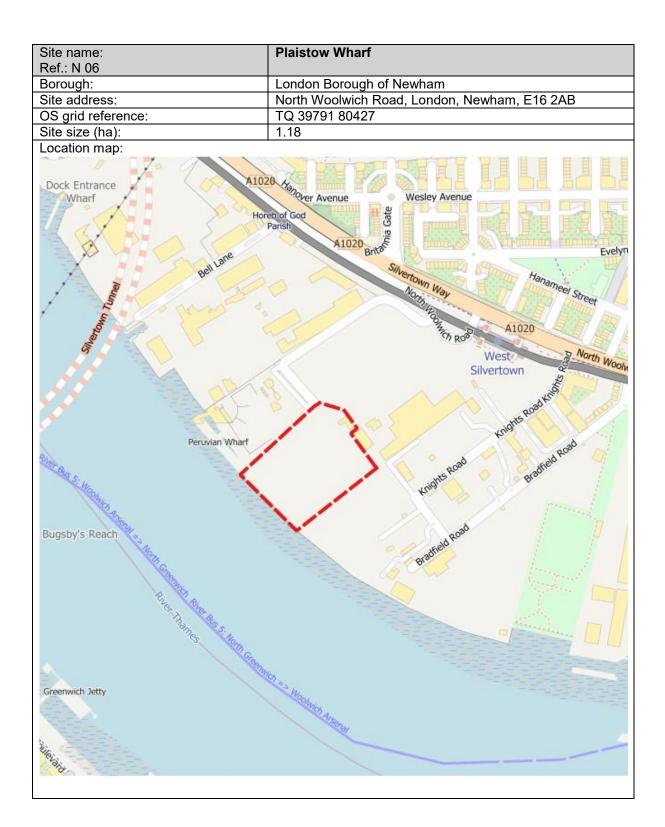












## London Borough of Redbridge

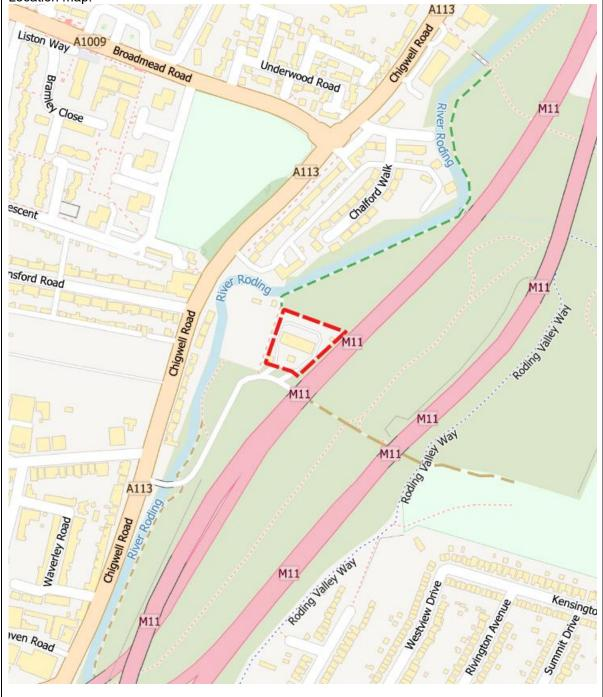
Site name: Ref.: RB 04	45-47, Roebuck Road, Hainault Business Park
Borough:	London Borough of Redbridge
Site address:	45-47 Roebuck Road, Hainault Ind Est, Ilford, Essex, IG6 3TU
OS grid reference:	TQ 46792 91973
Site size (ha):	0.21

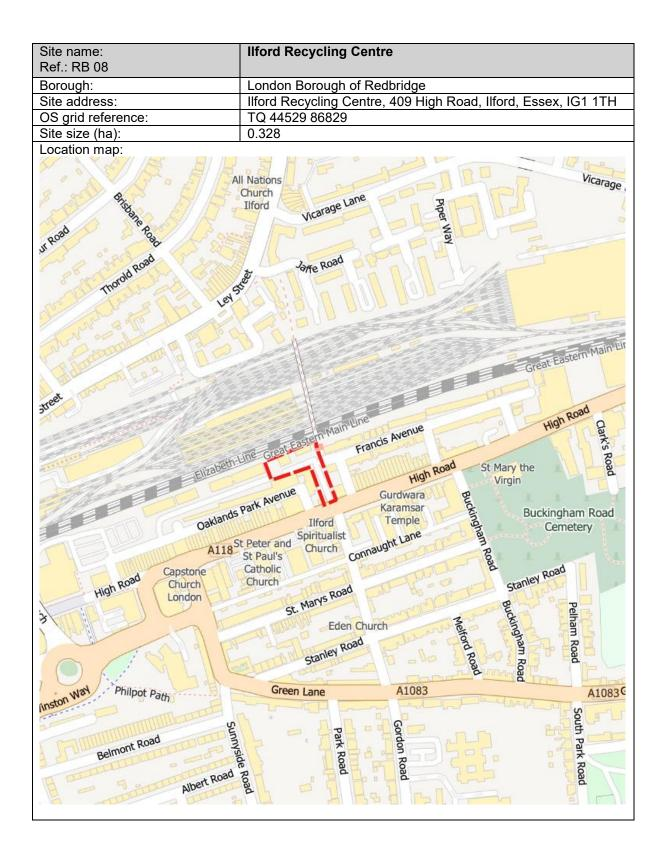
Location map:

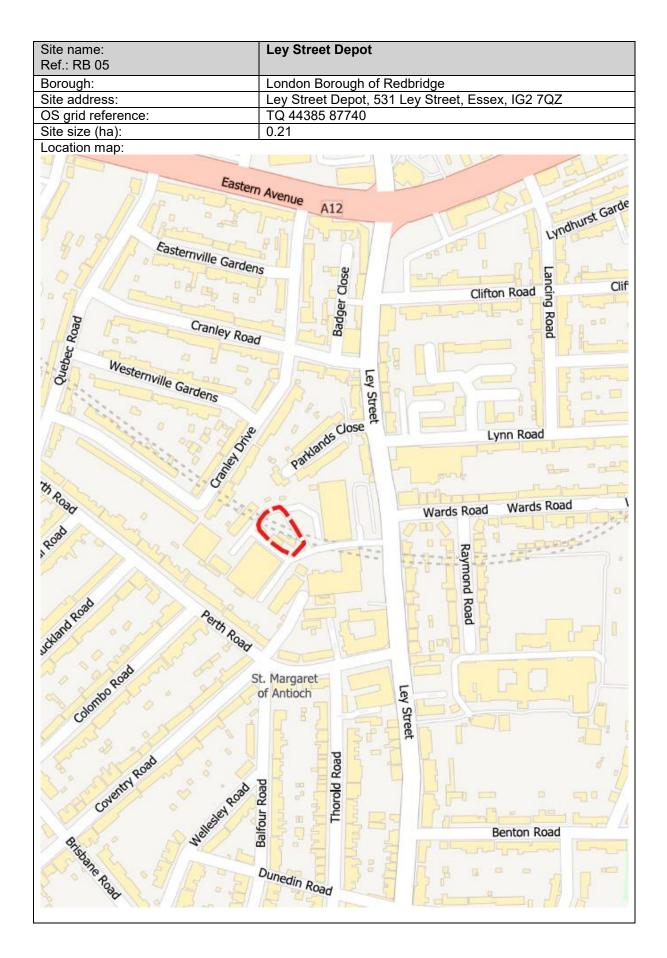


Site name: Ref.: RB 07	Chigwell Road Reuse and Recycling Centre
Borough:	London Borough of Redbridge
Site address:	Reuse and Recycling Centre, Chigwell Road, Woodford,
	Essex, IG8 8PP
OS grid reference:	TQ 41550 90810
Site size (ha):	0.49

Location map:







Site name: Ref.: RB 01	Unit U, Pegasus Works
Borough:	London Borough of Redbridge
Site address:	Unit U, Roebuck Road, Hainault Business Park, Pegasus Works IG6 3UF
OS grid reference:	TQ 46970 91868
Site size (ha):	0.11

Location map:

